CONTACT INFORMATION

LOWNDES COUNTY
ENGINEERING DEPT. - MIKE FLETCHER, PE 671-2424
UTILITIES DEPT. - STEVE STALVEY 671-2500

LEA

PROJECT ENGINEER - CLAYTON MILLIGAN, PE PRINCIPAL-IN-CHARGE - JEFF LOVELL, PE

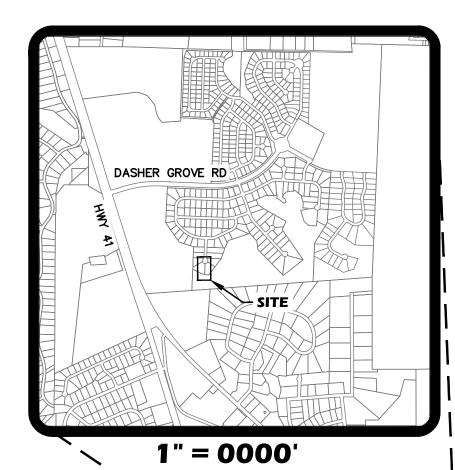
24-HOUR CONTACT
NAME
TITLE
ADDRESS

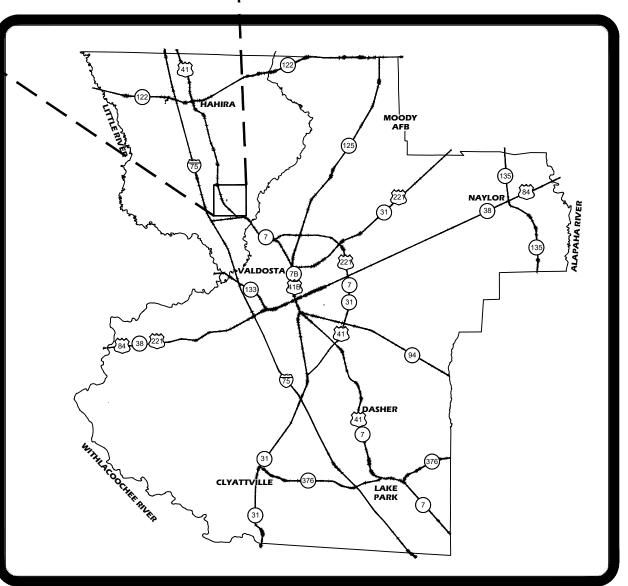
GROVE POINT LIFT STATION ACCESS

FOR



LEA PROJECT NUMBER 0010-148 SUBMITTAL DATE: APRIL 10, 2023 LOWNDES COUNTY, GEORGIA





LOCATION MAP N.T.S.

DRAWING INDEX

SHEETDESCRIPTIONC-1COVERC-2EXISTING SITE

LEGEND

GAS LINE
WATER LINE

SEWER LINE
FORCE MAIN

STORM PIPE

EASEMENT

FENCE SPOT ELEV.

PROPERTY LINE

FLOW ARROW FIRE HYDRANT WATER VALVE

WATER METER

CLEANOUT

UTILITY POLE
GAS VALVE
MAILBOX

WATER SERVICE

SEWER MANHOLE
STORM CATCHBASIN

STORM GRATE INLET
STORM HEADWALL
FLARED END SECTION

WATER FIRE DEPARTMENT

WS

OVERHEAD POWER
UNDERGROUND POWER
UNDERGROUND CABLE

RIGHT-OF-WAY LINE

C-2 EXISTING SITE SURVEY
C-3 PROPOSED SITE PLAN
C-4 PROPOSED GRADING



GA CORP# 0419099
FL CORP# F04000002135

P.O. Box 2830
3998 Inner Perimeter Road
Valdosta, GA 31604
Telephone: 229-253-0900
Fax: 229-253-1842
E-mail: lea@lea-pc.com

GROVE POINT LIFT STATION ACCESS



LOWNDES COUNTY
STATE OF GEORGIA

REVISIONS
DATE DESCRIPTION



Know what's **below. Call** before you dig.

IF YOU DIG GEORGIA...
CALL US FIRST!

UTILITIES PROTECTION CENTER

IT'S THE LAW

www.gaupc.com

PROPOSED

WS

SCALE:	N.T.S.
DESIGNED BY:	МСМ
CHECKED BY:	МСМ
SUBMITTAL DATE:	04/10/23
	,,

THESE DRAWINGS ARE THE PROPERTY OF THE ENGINEER AND MAY NOT BE REPRODUCED OR REUSED WITHOUT PERMISSION AND CREDIT.

© LEA 2022

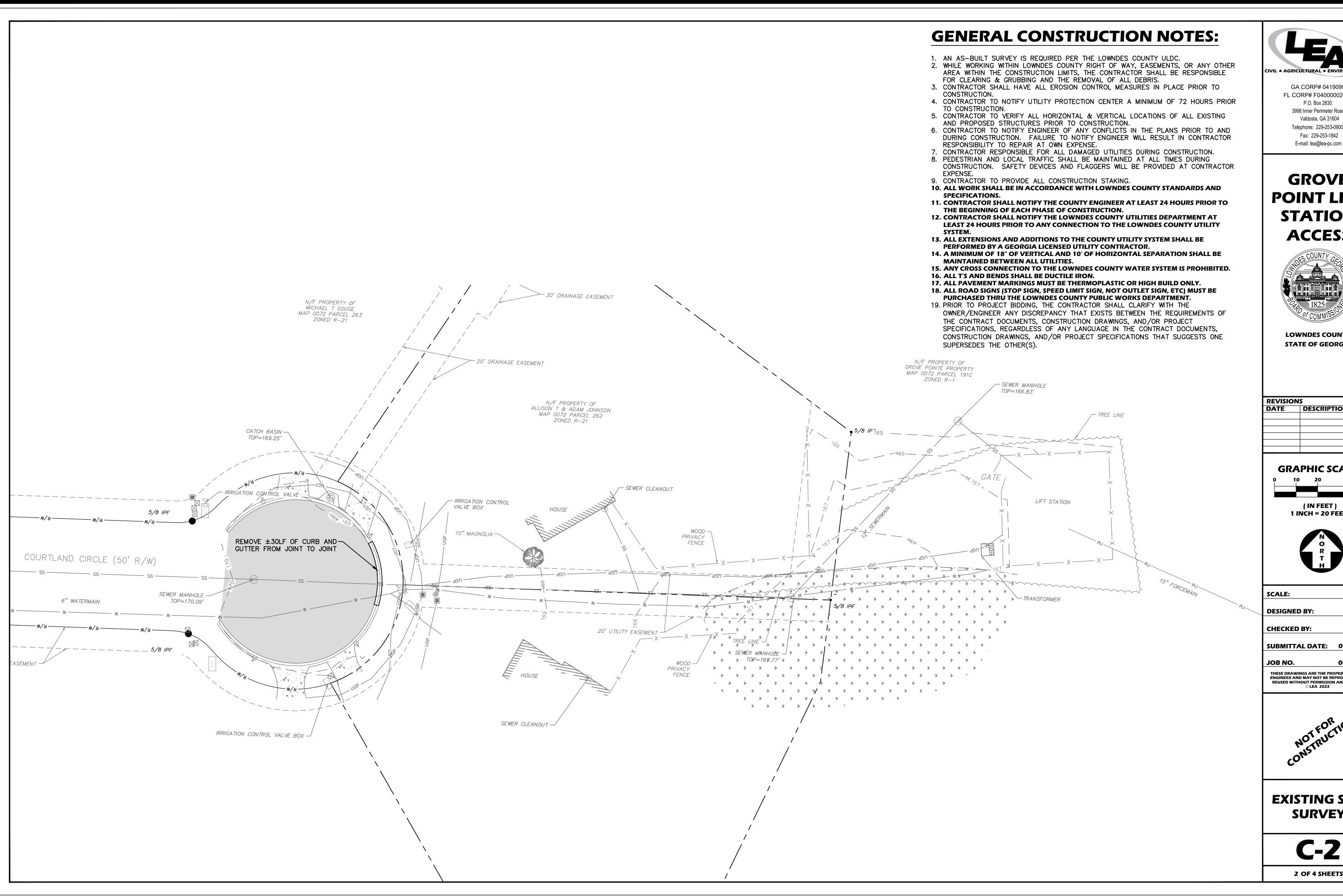
NOTFORTON

COVER

C-1

1 OF 4 SHEETS

CIVIL = AGRICULTURAL = ENVIRONMENTAL



GA CORP# 0419099 FL CORP# F04000002135 P.O. Box 2830 3998 Inner Perimeter Road Valdosta, GA 31604 Telephone: 229-253-0900

GROVE POINT LIFT STATION ACCESS



LOWNDES COUNTY STATE OF GEORGIA

DATE DESCRIPTION

GRAPHIC SCALE

(IN FEET) 1 INCH = 20 FEET

1"=20'

MCM

MCM

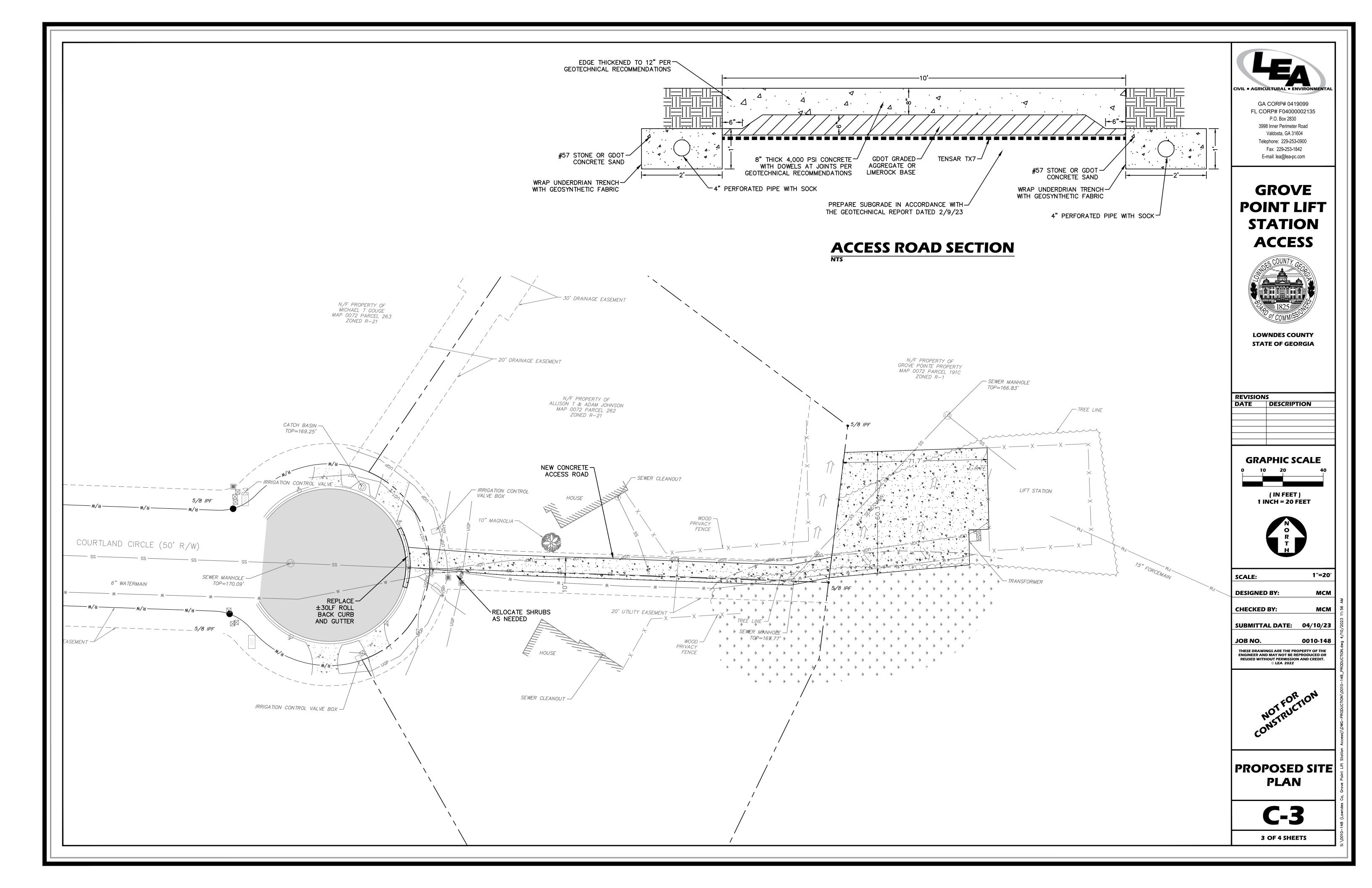
SUBMITTAL DATE: 04/10/23

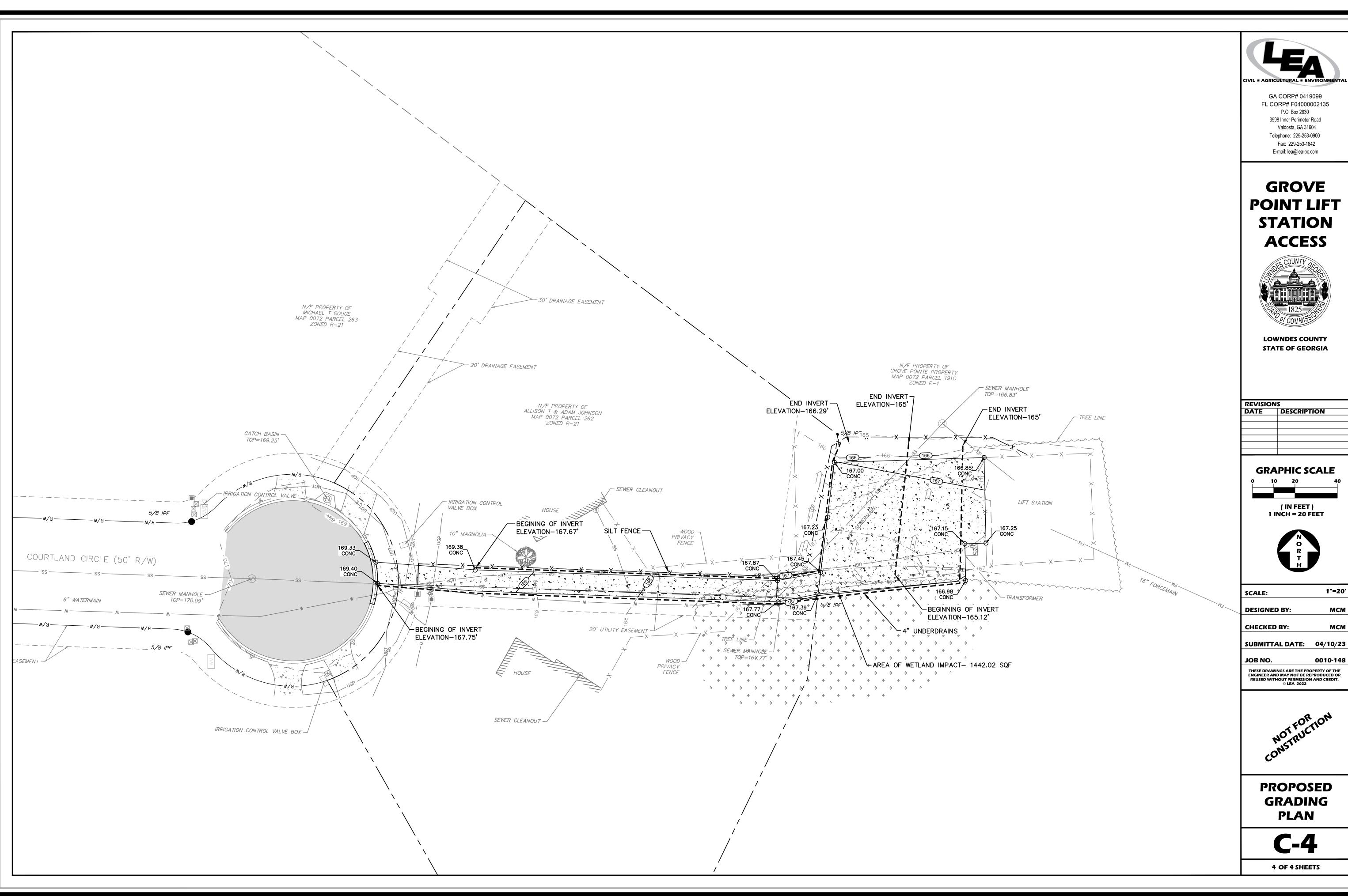
0010-148

THESE DRAWINGS ARE THE PROPERTY OF THE ENGINEER AND MAY NOT BE REPRODUCED OR REUSED WITHOUT PERMISSION AND CREDIT

EXISTING SITE SURVEY

2 OF 4 SHEETS







GA CORP# 0419099 FL CORP# F04000002135 P.O. Box 2830 3998 Inner Perimeter Road Valdosta, GA 31604 Telephone: 229-253-0900 Fax: 229-253-1842 E-mail: lea@lea-pc.com

GROVE POINT LIFT STATION ACCESS



LOWNDES COUNTY STATE OF GEORGIA

DATE DESCRIPTION

GRAPHIC SCALE

(IN FEET) 1 INCH = 20 FEET



1"=20' MCM

MCM

0010-148

THESE DRAWINGS ARE THE PROPERTY OF THE ENGINEER AND MAY NOT BE REPRODUCED OR REUSED WITHOUT PERMISSION AND CREDIT.

© LEA 2022

PROPOSED GRADING PLAN

4 OF 4 SHEETS